

EMergent News

Engaging You, Engaging the Community

July-August 2018



BOOTS ON THE GROUND: SLIP SLIDING AWAY

By Matt Brown, CEM, CFPS, Chief, Allegheny County Department of Emergency Services

Landslide Response and Recovery in Allegheny County

Shortly after ringing in the New Year, Allegheny County and much of the surrounding region began seeing extreme levels of precipitation and temperature shifts and repeated cycles of heavy Much of the precipitation precipitation. (snow and rain) remains just below the ground surface even today, nearly eight months into the year.

The continuous impacts of the flooding and overall precipitation continue to plaque Allegheny County and probably will for quite some time. Allegheny County Emergency Services (ACES) has been assisting with preparing for, responding to and recovering from flooding, river ice jams, flash flooding, Photo © Matt Brown

landslides and embankment failures since February. However, the normal emergency management posture can be challenging when the event or incident seems to never end and continues to progressively worsen.

The Impact Communication

The following executive summary was drafted and released for the purposes of elevating the attention of what we were seeing play out in front of us on a weekly basis. My previous career was also in public safety/ emergency response, but in the private sector. We would use these summaries to draw attention to matters or incidents at the executive level. This executive summary became the basis for our Impact Statement.

"Normal emergency management posture can be challenging when the event or incident seems to never end and continues to progressively worsen."

(continued next page)

Pennsylvania Emergency Management Agency







- 1. Boots on the Ground: TITLE
- 4. PEMA Director Update
- 5. PA Landslides
- 7. Hurricane Mapping
- 8. 2018 Hurricane Season
- 9. Legislative Update
- 10. Engaging Faith Based Organizations
 - Grants Update
- 11. SPR/THIRA
- 12. PA Fireworks Law
- 13. PA Disaster History
- 14. Training Update
- 15. Emergency Manager Tool of the Month



www.pema.pa.gov

BOOTS: ALLEGHENY COUNTY

(continued from page 1)

April 7, 2018

adversely impacted by extreme amounts of response - and we are only into early April with precipitation since February 15, 2018 to the current many spring weather events predicted. date. The impacts to the communities and the continuous nature of these weather cycles has businesses within Allegheny County have been severely impacted every person and element of severe in many cases and include flood damages, Allegheny County and continues to threaten the river ice jams, continuous large-scale landslides, area with additional flooding and landslides as we utility damages including exposed piping, wires and speak. Resiliency is a cornerstone of Allegheny downed poles, major and frequent interruptions to County in all aspects of government and with our transportation systems and routes and in the most residents; however, our combined capacity to severe cases, complete destruction of individual recover from these extreme conditions continues to homes and properties. Lastly has been the extreme be in jeopardy and impactful to the residents of impact to Allegheny County public safety agencies, Allegheny County. many of which are volunteer and have had their own member's homes and properties impacted The Geologist Perspective from the constant string of severe weather. Several municipalities have current declarations enacted. Service (NWS) Pittsburgh has confirmed that Western Pennsylvania in Landslides. February 2018 is recorded as receiving the highest Tribune-Review, May 4, 2018, http://triblive.com. level of precipitation on record for Allegheny County in the month of February. NWS Pittsburgh official Bruce Roth can't remember a more active landslide records show from February 15th to April 4th, a total of 9.68" of precipitation was recorded at Pittsburgh International Airport and 8.68" of precipitation was recorded at Allegheny County Airport.

ACES has communicated, and continues to communicate, the watches and warnings to all 130 municipal emergency management coordinators and first responders. ACES prepared for and organized a formal damage assessment process with the assistance of the PEMA Western Area Office beginning after the first back to back weeks of severe rainfall in late February. All known damages related to public assistance (PA) and individual assistance (IA) have been documented and the list continues to grow daily. Currently the District 10 (including Armstrong, Butler and Indiana PA number just for Allegheny County exceeds \$12.2 counties) and District 12 (made up of Greene, million. The IA number includes over 55 residences Fayette, Washington and Westmoreland counties.) impacted and dozens of structures in danger of being impacted.

extremely stretched financially or have completely

exhausted their available budgets related to storm, Allegheny County has been and continues to be rain and flooding damages, as well as landslide The

disaster The following excerpt is reprinted with permission The National Weather by Ben Schmitt: Historic Precipitation Drowns Pittsburgh

> season in Western Pennsylvania during his 30 years as a geotechnical engineer.

Blame the record-breaking wet weather.

"When you have more rain and the water table rises, that's a big factor in whether or not some of these slide-prone areas become unstable," said Roth, director of engineering for GAI Consultants in Homestead. Record-setting precipitation has given way to hundreds of landslides across Southwestern Pennsylvania, according to a PennDOT count.

Some 70 slides have been reported in PennDOT's District 11, which includes Pittsburgh and Alleghenv County. More than 200 have been reported in both

From Jan. 1 through this week, the region broke a more than century-old record with 18.71 inches of Many municipalities within Allegheny County are precipitation. The normal is 11.25 inches. (Continued on page 3)

BOOTS: ALLEGHENY COUNTY

(continued from page 2)

The previous wettest start to a year occurred in 1890, with 18.43 inches of precipitation, according to Chris Leonardi, a meteorologist for the National Weather Service in Moon. The region's hilly areas, steep grades and geology are a perfect formula for landslides, Roth said.

Southwestern Pennsylvania is home to a type of rock called redbed - claystone that weakens and crumbles when it becomes wet. Redbed layers are particularly common in the region's hillsides.

"When redbed weathers to soil, that soil is very weak," Roth said. "Add water to that, and you have a landslide."

The Continued Tasks and Impacts

Fast forward to today, Allegheny County has issued three disaster declarations thus far in 2018. The Most recently, County Executive Rich Fitzgerald first related to landslides and embankment failures created a Landslide Task Force which I am that resulted from record setting amounts of co-chairing along with Public Works Director precipitation. made for flooding on June 20th and July 2nd through county July 5th. assessments related to all three disasters and, yes, US Army Corp of Engineers, PEMA, and regional the ground is still saturated and moving all over the geologist experts from the private sector and area county. have completed hundreds of physical rescues since but plans to organize a shared mission related to the start of the new year. We have completed regional flooding and landslides for the purposes of assessment reviews for two of the disasters determining recommendations for improvement in through the local, county, PEMA and FEMA. We preparedness and response of additional flooding have assisted in organizing multiple MARC's and landslides. These are long-term issues that (multi-agency resource center) and now an SBA have the potential to continue to impact our county declaration.

For more information, contact :

Matt Brown, CEM, CFPS Chief Allegheny County Department of **Emergency Services** Phone: (412) 473-2303 Email: Matthew.Brown@AlleghenyCounty.us www.alleghenycounty.us/emergency-services



Photo © Matt Brown

Two additional declarations were Stephen G. Shanley, PE. The group is comprised of emergency management, utility ACES continues to tally damage representatives, the National Weather Service, the Our Swiftwater/Flood Response Teams universities. This task force is in the early stages, for many years to come

> We continue to see large amounts of rain, often in short periods of time and in isolated areas throughout our county and region. The statements we made in early April continue to unfold almost every time it rains or storms – more flooding, more landslides, more embankment failures, more damage assessments and no guick solution. With effective communication and a resilient frame of operations, we will continue to improve and recover.

PEMA DIRECTOR'S UPDATE

By Richard D. Flinn, Jr., Director Pennsylvania Emergency Management Agency



I hope everyone is having an enjoyable and safe summer. Ι recently attended two events that provided excellent information that I shared at the recent In-Service Trainings throughout the state. I thought it would be valuable to you if I summarized some of the key points from these events. In this issue, I'll address the National

Management Association's Emergency (NEMA) Board of Directors meeting.

I attended the Board of Director's meeting in Lexington, KY, that focused on NEMA's strategic plan. Dave Kauffman, former FEMA Associate Administrator, provided a session on Planning for the Future. Some of the key points provided were:

- Emergency Management tends to focus on looking back versus looking forward in preparedness, response, and recovery planning.
- The world continues to change and as emergency managers, we need to plan for those changes. four general areas of change:
 - 1. Population Growth
 - 2. Demographic / Population Diversity
 - 3. Public Health Challenges
 - 4. Global Warming
- Over 80 percent of that population will live to have a great summer. in what was described as Mega Regions or primarily Urban Areas. The global population will increase by 60-million in the next 25 years.

- Demographic/Population Diversity:
 - A. Aging: The population will continue to have a greater number of senior citizens. It is estimated that by 2040 22 percent of the population will be 65 or older.
 - B. Diversity: We will continue to serve an increasing number of citizens that have cultural, religious and linguistic differences.
- Public Health Challenges: Increase in health issues ranging from obesity, diabetes to infectious diseases. We are already faced with Ebola, Zika and the Opioid Epidemic and the Health Funds from the Federal Government will or may continue to dwindle.
- Global Warming: Changes in Concentrations of Water - an example was given in a 12month period two states, Missouri and Texas, saw record flooding one year and the verv next year, record droughts. Additionally, we have experienced more intense storms from 10 inches of rain in a four hour period causing massive flash floods to landslides to tornadoes to severe wild fires.

Mr. Kauffman focused on The key point of this presentation was that as emergency managers, we must plan for addressing the consequences of the future.

> In the next issue, I'll talk about the First Annual National Emergency Managers Leadership Conference.

Population Growth- 1.5 million people are Thank you for your continued dedication to added to the global population every week. emergency management and I hope you continue



www.nemaweb.org

Pennsylvania Landslides

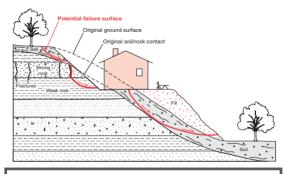
Helen L. Delano P. G. | Senior Geologic Scientist Pennsylvania Department of Conservation and Natural Resources, Bureau of Topographic and Geologic Survey

Landslides are natural features, but commonly interact with human infrastructure. Retaining walls fail. Water lines leak. Storm drains clog or leak or are diverted. These can be either contributing causes or effects of landslides.

There are multiple types of landslides but all involve material strength, slope and gravity. On a stable slope these are balanced, but when strength, weight or slope changes, support can fail and a landslide occurs. Depending on the strength of the rock and soil, landslides can occur even on fairly gentle slopes.



The most common change triggering landslides is increased moisture which weakens soil or fill material. Heavy rain or a long period of wet weather leads to increased soil moisture. This is at the root of the winter/spring surge of landslide activity that has plagued southwestern Pennsylvania in 2018. We cannot control rainfall, but we can make sure that storm drains direct water away from sites where water will increase slide hazards. Aging infrastructure is another source of water. Small movement of a slide can rupture water or sewer line and become a larger problem very rapidly.



Some possible landslide types on a cut and filled slope common in residential developments in

In southwestern PA, two common landslide types are shallow debris flows and deeper seated soil and debris slumps and slides in rock, soil and/or fill. The shallow ones are commonly fast moving, involve only soil and trees and debris, and occur with heavy local rain events. Deep slides may creep slowly for months or years before speeding up suddenly with increased moisture and commonly reactivate after an apparent halt.

Managing safety in a landslide situation may need to include thinking bigger than the immediately obvious damage. Many active slides are small parts of larger, older complexes that have moved in the past. Progressive upslope failure, downslope movement of material, and disruption of roads

and utilities are common.

Landslides may damage buildings, but also affect roads, parking lots, wooded slopes and almost anywhere with a slope. Damage to community happens from commuter delays, loss of access from a closed road that is a key route for emergency vehicles, or a driveway or dead-end road that is the only access to homes. Damage to utility lines can make otherwise sound houses unusable.

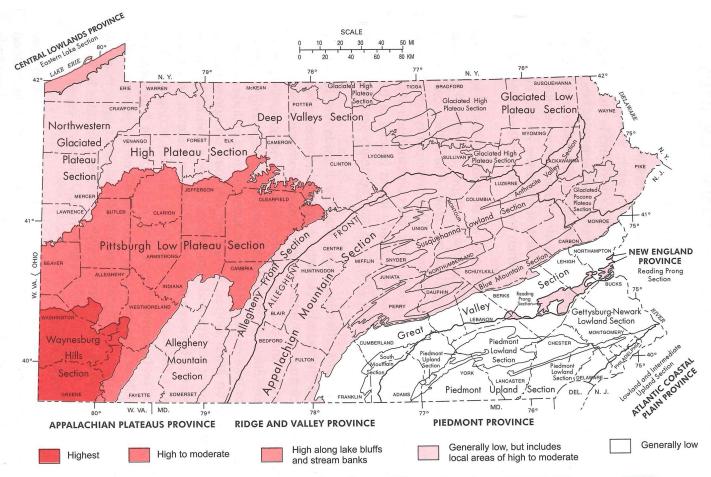
A landslide may slow or stop when the immediate source of water or stress is removed. The basic weakness remains and reactivation is easier than starting initial movement.

There is no specific legal structure for landslides in Pennsylvania, unless linked to another regulated

Links to more information can be found at <u>http://www.dcnr.pa.gov/Geology/GeologicHazards/Landslides</u>

Pennsylvania Emergency Management Agency

Pennsylvania Landslides (continued from page 4)



Pennsylvania Landslide Susceptibility

Figure 1. The physiographic provinces and sections of Pennsylvania, and landslide susceptibility.

Landslide Dos and Don'ts for homeowners to avoid potential disaster

- DO look at surrounding area for evidence of other potential movement and monitor for changes.
- DO try to divert or limit water flowing into a landslide area.
- DO consult licensed professional geologist or engineer familiar with slope stability and local geology to determine site conditions and develop plan of action.
- DO NOT add fill or excavate material from a landslide area without careful analysis of the entire site. It is easy to make the situation worse by hasty action.



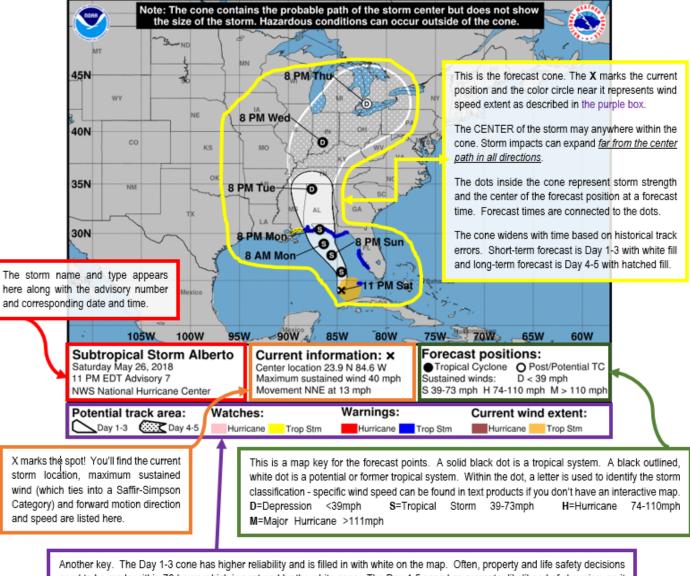
www.DCNR.pa.gov www.DCNR.pa.gov/Geology

MAPPING OUT THE DETAILS

By Jeff Jumper, State Meteorologist Pennsylvania Emergency Management Agency

We're one month into hurricane season and we've already seen the National Hurricane Center (NHC) forecast maps posted for 2018. There is a lot of information contained on the map and this article is designed to be a mini-tutorial on some key points to consider when reading the NHC forecast map.

We'll use Subtropical Storm Alberto as our example. This is the NHC forecast from Saturday, May 26, 2018 at 11PM. The NHC typically issues new forecasts for storms every six hours (5 A.M., 11 A.M., 5 P.M., and 11 P.M) with position updates (usually 8 A.M., 2 P.M., 8 P.M., and 2 A.M). Details on how to read the map are below based on color coded parts of the map.



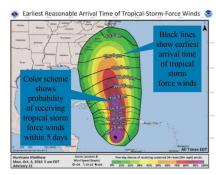
Another Key. The Day 1-3 cone has higher reliability and is filled in with white on the map. Otten, property and line safety decisions need to be made within 72-hours which is captured by the white cone. The Day 4-5 cone has a greater likelihood of changing, so it is hatched since it's an extended forecast. Tropical Storm and Hurricane Watch and Warning colors displayed on the map are defined here. Finally, the colors for the current extent of tropical storm and hurricane force winds near the X on the map are defined.

2018 HURRICANE SEASON

June 1st marked the annual beginning of the Atlantic hurricane season. The National Hurricane Center (NHC) posts forecasts for storms and their potential impacts at www.hurricanes.gov.

The NHC recently issued guidance for responders and the public. Below is what you can expect to see this season:

Tropical Storm Wind Arrival Graphics:



Newly operational in 2018, they depict when tropical storm include the likely arrival time earliest and the reasonable arrival time.

Public Advisory:

Information about watches, warnings, anticipated hazards. Previously, information was limited to a 48-hour discussion of the forecast. This year, Public Advisories will discuss the track and intensity forecast routinely through 72 hours, and allow the flexibility to discuss the forecast through Tropical Depression - Sustained winds are less five days when conditions warrant.

Potential Tropical Cyclones:

The NHC can initiate advisories for systems that are not yet Tropical Cyclones, if they could bring Hurricane - Sustained winds are 74 mph or Tropical Storm or Hurricane conditions to land within 48 hours.



National Hurricane The Center does not control the naming of tropical storms. Instead, there is

a strict procedure established by the World Meteorological Organization. For Atlantic hurricanes, there is a list of male and female names which are used on a six-year rotation.

Cone Graphic with Initial Wind Field:



Last season, the NHC added the initial wind field to the forecast cone graphic. This reinforces change that the forecast cone not an impact is graphic and hazards can occur well outside the cone.

Important Definitions:

winds could begin Hurricane Watch - Hurricane conditions are for locations. These possible within the watch area, generally within 48 most hours of the onset of tropical storm force winds.

> Hurricane Warning - Hurricane conditions are expected within the warning area, generally within 36 hours of the onset of tropical storm force winds.

Storm Surge Watch - There is the possibility of life-threatening inundation generally within 48 and hours.

Storm Surge Warning - There is a danger of life-threatening inundation generally within 36 hours.

than 39 mph

Tropical Storm - Sustained winds are between 39 and 73 mph

greater

Major Hurricane - Sustained winds are 111 mph or greater

2018 Atlantic Hurricane Names					
Alberto	Helene	Oscar			
Beryl	Isaac	Patty			
Chris	Joyce	Rafael			
Debby	Kirk	Sara			
Ernesto	Leslie	Tony			
Florence	Michael	Valerie			
Gordon	Nadine	William			



9

LEGISLATIVE UPDATE

By Westburn Majors

Legislative Liaison, PEMA

Title 35 Update

BUDGET: After months of negotiation with bipartisan legislative leaders, Governor Wolf signed the General Appropriations bill for fiscal year 2018-2019 ahead of the June 30th deadline. The \$32.7 billion spending plan, represents a 1.7 percent increase over the previous year with no increases in state taxes or fees.

This bi-partisan budget includes continuing investments in education and workforce development and expands options for access to quality, affordable healthcare, increase funding for public safety, environmental protection, as well as working to streamline government to better serve Pennsylvanians.

OPIODS: On June 28th Governor Wolf announced the second renewal of his 90-day opioid disaster declaration, which was introduced in January, renewed in April and set to expire July 4th. The renewal allows for the initiatives introduced in the past 180 days to continue without interruption, including the enhanced collaboration across state government through regional Opioid Command Center meetings and increased data collection with the Opioid Data Dashboard.

In addition to the extension of the opioid declaration, the Governor signed Senate Bill 978 into law which gives hospice staff the authority to properly destroy unused drugs following a patient's death. Previously, hospice staff had to return any unused pharmaceuticals to the family. This bill, sponsored by Senator Lisa Baker, was designed to streamline the disposal process for unused medication as well as to prevent prescribed drugs from falling into the wrong hands.

The General Assembly is currently recessed for the summer. The Legislature is scheduled to return to session after the Labor Day holiday. When they do return, there are only 11 voting days planned to close out the 2017-2018 Legislative Session.

This provides the Legislature with a very small window to move legislation that PEMA would like to

see signed into law.

Senate Bill 1001: Creation of a Public Health Emergency Declaration

- In April, Senator Costa introduced legislation to empower the Secretary of Health to declare a public health emergency. This would provide for a streamlined tool for deploying resources to deal with opioid or another health crisis.
- Prior to the break for summer recess, the Senate unanimously passed an amended version of the bill to create the designation of a Public Health Emergency Declaration, which empowers the Department of Health to waive regulations, create new temporary regulations, publish notice in the Pennsylvania Bulletin for tracking and treating a disease, illness, or event, and allow public workers to provide treatment to control the emergency.
- The bill is currently awaiting consideration in the House Health Committee.

Senate Bill 1019: Title 35 Rewrite


On June 13th, the Senate Veterans Affairs and Emergency Preparedness Committee met to consider Senate Bill 1019. The bill, sponsored by Senator Vulakovich, provides for the update to the Emergency Management Services Code known as Title 35. The bill, as originally drafted, made revisions that PEMA recommended after years of work with our stakeholder community.

The Senate committee adopted several amendments to the bill, including:

- Technical changes agreed to by PEMA, CCAP, PSATS, and the Boroughs Association.
- Requiring Senate confirmation of the PEMA Director.
- Repealing the prohibition on firearm sales during an emergency declaration.
- Adding the Fire Commissioner and chair of the Geospatial Coordination Board as voting members of the 9-1-1 Advisory Board.
- Extending the 9-1-1 law for an additional two years, June 30, 2019 to June 30, 2021.
- Clarifying language that online training is available for career and volunteer firefighters; expanding eligible use of fire grants and fire relief funding. (continued next page)

Engaging Faith-Based and Community Organizations: Planning Considerations for **Emergency Managers**

By Karl Jones, Secretary Pennsylvania VOAD



Recently, released by FEMA and the DHS Center for Faith and Opportunity Initiatives, this quide provides а methodology for emergency managers to engage with faith-based and community organizations in enhancing the resiliency of our communities. By identifying,

and building partnerships engaging, with these groups, particularly those in racially, ethnically, economically, and religiously diverse communities, emergency managers can provide training and technical assistance to strengthen their skills, connect them with existing partners, then integrate them into emergency and management plans and exercises before an event occurs thus increasing response and recovery capability. This document also provides lists of resources available to help build relationships between emergency management and faith-based and community organizations.

To download a copy, click here: Engaging Faithbased and Community Organizations: Planning Considerations for Emergency Managers, or visit: https://www.fema.gov/plan.

LEGISLATIVE UPDATE (Continued From Page 7)

Committee. This committee reviews the legislation to determine if it will have any fiscal impact to the the executive board of regional task forces. Commonwealth. Senate Bill 1019 will need to be voted out of committee, and the full Senate before PEMA remains engaged and will continue to work receiving consideration in the House.

PEMA and the administration have concerns with the bill in its current form, including language that If the bill does not reach the Governor's Desk prior requires Senate confirmation of the PEMA Director, and repealing the Governor's ability to prohibit will need to start this process over in the firearm sales during an emergency declaration.

PEMA GRANTS UPDATE

Pennsylvania The Emergency Management Agency (PEMA) is pleased to announce the implementation of Electronic Single Application (ESA) and electronic signature (E-Signature) on federal and state-funded grants to be issued for the upcoming State Fiscal Year 2018-2019 Radiation Emergency Response Fund (RERF) and Hazardous Material Response Fund (HMRF), and the Federal Fiscal Year 2018 Homeland Security Grant Program (HSGP).

PEMA will issue E-Signature invitations via email to the authorized signatories within the county whose names the agency has on file. Each signer will be required to complete a one-time individual registration in the ESA E-Signature system. Once registered, each individual who is issued an E-Signature notification via email will be required to utilize the User ID and Password established at the time of registration.

Important Dates

7/15 - EMPG 3rd Quarter Report Due 7/31 - HMRF Final Report Due 7/31 - RERF Final Report Due 8/31 - HSGP Closes

For questions or more information, contact the PEMA Bureau of Grants Management at RA-dgmhmgrants@pa.gov

Additionally, upon consideration and understanding of the strong concerns expressed by the EM The bill is currently in the Senate Appropriations community throughout the process to date, PEMA will pursue removal of language that would expand

> with the General Assembly to address these issues prior to the end of this session.

> to the end of the session, then all interested parties 2019-2020 session which begins in January.

FEDERAL EMERGENCY MANAGEMENT AGENCY ANNOUNCEMENTS



FEMA's National Preparedness Assessment Division released the updated Comprehensive Preparedness Guide (CPG) 201 to reflect the changes in methodology for the Threat and Hazard Identification and Risk Assessment (THIRA) and the Stakeholder Preparedness Review (SPR), formerly the State Preparedness Report. The updated methodology goes into effect this year.

Updated SPR Methodology for 2018

Jurisdictions will now:

- Report a numerical capability gap based on their capability target;
- Identify specific POETE areas that contain gaps;
- Provide free text descriptions for each POETE area;
- Describe their intended approaches to bridge those capability gaps This will be the basis for projects in FY2019

Pennsylvania THIRA Process for 2018

- Step 1: Identify Threats and Hazards
- Step 2: Define Contexts and Impacts
- Step 3: Set Capability Targets

Pennsylvania SPR Process for 2018

- Step 1: Access Capabilities
- Step 2: Identify and Address Capability Gaps
- Step 3: Report Grant Impacts on Gaps


Next Steps

- PEMA will continue to schedule meetings with the task forces, and looking for additional data from counties to help complete the process
- PEMA will send out guidance and tools so you may gather information prior to meetings:
- Whole Community Input Form (pre-filled with the scenarios, impacts, and statements)
- CPG 201 v3 & Summary
- NIMS Reporting
- ALL THIRA/SPR information (on your Whole Community input forms) are due to PEMA no later than September 30, 2018.

For more information, please see CPG-201, 3rd Edition, available at: <u>https://www.fema.gov/threat-and-hazard-identification-and-risk-assessment</u>.

For Assistance from PEMA, contact one of the following:

- Kirsten Cohick, NIMS Coordinator at <u>kcohick@pa.gov</u>
- Robert Goodman, Planner 2 at <u>rogoodman@pa.gov</u>
- Lexi Passaro, Planner 2 at <u>apassaro@pa.gov</u>



Pennsylvania Emergency Management Agency

PENNSYLVANIA'S NEW FIREWORKS LAW

House Bill 542 was signed into law on October 30, 2017. Under the new law, the Fireworks Act of 1939 was repealed and replaced in its entirety. The questions and answers below highlight the most noteworthy changes.

- O: Which fireworks are Pennsylvania residents now allowed to purchase and use?
- A: Consumers can now purchase and use "Class C" or "consumer-grade" fireworks that include firecrackers, Roman Candles, bottle rockets, and similar fireworks that contain a maximum of 50 milligrams of explosive material. The expansion includes those fireworks that were previously only available to out-of-state residents.

FIREWORK

"Display fireworks," which are classified as including salutes that contain more than two grains or 130

milligrams of explosive materials, and professional-grade aerial shells containing more than 60 grams of pyrotechnic compositions, are still only to be used by professionals with a permit from the municipality where the display will take place.

- Q: Who can purchase fireworks?
- A: Anyone 18 years of age or older can purchase them.
- Q: What are the restrictions on where they can be used?
- A: They cannot be ignited or discharged on a public or private property without express permission of the property owner.
 - They cannot be discharged from or within a motor vehicle or building.
 - They cannot be discharged toward a motor vehicle or building.
 - They cannot be discharged within 150 feet of an occupied structure.
 - They cannot be discharged while the person is under the influence of alcohol, a controlled substance, or another drug.
 - Also, it is recommended that you check with your local municipality, as you may also be subject to applicable local ordinances.
- Q: Where can the fireworks be purchased?
- A: They can be purchased at any licensed facility, including temporary ones. The licenses are issued by the Pennsylvania Department of Agriculture. Examples of temporary facilities include tents or other structures found in parking lots. These temporary structures can sell fireworks between the dates of June 15th through July 8th, and December 21st through January 2nd each year. For more on Pennsylvania Department of Agriculture licensing, information go to http:// www.aqriculture.pa.gov/Business Industry/fireworks/Pages/default.aspx)



PENNSYLVANIA DISASTER IN HISTORY

The Troy Record New York 1962-07-17

Somerset, PA Collision Inside Tunnel, July 1962

Crash Kills Pair; 23 Hurt.

Somerset, Pa. (AP) - An elderly out-of-state couple were killed vesterday in a fiery accident inside the Laurel Hill Tunnel of the Pennsylvania Turnpike. At least 23 persons were taken to a hospital for treatment of smoke inhalation, State Police report. The dead were identified as Elmer J. Burnsvold, 76, of Tampa, Fla., and his wife, Maude, about 75. State Police said the couple were killed in а collision between а car and tractor-trailer hauling steel. The man was dead on arrival at Frick Memorial Hospital in Mount Pleasant, and the woman died there shortly after arrival. A fire caused by the collision choked the tunnel with dense smoke, hampering the efforts police and firefighters to untangle the resulting traffic jam and reach the accident. of extinguished the blaze after But firemen some 80 minutes it began. At least 23 persons were taken to the Somerset Community Hospital for treatment for shock and smoke inhalation and at least twelve of them were hospitalized, a hospital spokesman said.

With summer vacations, travel on commonwealth roadways becomes heavy and tedious. One of the most memorable travel experiences for many are going through the tunnels on the PA Turnpike. This made the External Affairs team wonder about fires in the turnpike tunnels. Although there have been several fires, we found this article about an accident and fire that occurred in the Laurel Hill Tunnel in July, 1962. IN TRAFFIC MISHAP A headon collision near the east end of the Laurel Hill tunnel on the Pennsylvania Turnpike near the Donegal exit killed two elderly persons and sent 26 to the hospital suf-fering from smoke unhalation Monday afternon. Mr. and Mrs. Elmer J. Brunsvold, of Tampa. Fla, aged 78 and 73, died when their car, (photos 1 and 2) struck a tractor and trailer driven by Merle Eutsey of Stahlstown. An apparent rupture of side gas tanks on the rig caused the truck to burst into flames seconds after Eutsey escaped. He was uninjured. Photo 1 shows the driver's side of the death car which took most of the impact. This side was also damaged by the fire. Photo 2 shows the passenger's side with the front end bent in the crash. Traffic was held up along the turnpike for hours, with most cars being re-routed over the tunnel by-pass, usually used when weekend and holiday traffic causes an overload of the Laurel Hill tunnel. Traffic on Route 31 was heavy, but not nearly as congested as this view, photo 3, of the turnpike facing east just before the Donegal exit. At times the traffic was backed up for a reported 15 miles at this end, with traffic at the Somerset exit coming west in nearly the same condition. (Courier Photos-by Richard L Sine)

© The Daily Courier, Connellsville, PA July 17, 1962,

Pennsylvania Emergency Management Agency

www.pema.pa.gov

UPCOMING TRAINING—August/September

Session Name	Start Date	Location	Registration
			Deadline
Response to Active Shooter Events (CRASE) Train-the-Trainer	7-Aug-18	Lancaster County Public Safety Training Center	20-Jul-18
AWR343 Hurricane Awareness Course	9-Aug-18	Montgomery County EOC	2-Aug-18
AWR343 Hurricane Awareness Course	9-Aug-18	Montgomery County EOC	2-Aug-18
PEMA Headquarters Orientation for Emergency Management Coordinators	10-Aug-18	PEMA Headquarters Rm 127 (Elmerton Ave)	6-Aug-18
AWR232 Mass Fatalities Planning and Response for Rural Communities AWR-232	11-Aug-18	Cumberland County Department of Public Safety	27-Jul-18
AWR136 Essentials of Community Cybersecurity (AWR-136)	13-Aug-18	PEMA Headquarters Rm 112 (Elmerton Ave)	13-Aug-18
L948 Situational Awareness and Common Operational Picture for EOCs	14-Aug-18	Nontgomery County Fire Academy	7-Aug-18
Flood Proofing Workshop (Afternoon format)	14-Aug-18	York County OEM	14-Aug-18
US Army Corps of Engineers (USACE) Nonstructural Flood Risk Management Workshop	14-Aug-18	York County OEM	13-Aug-18
Flood Proofing Workshop (Afternoon format)	15-Aug-18	Trade and Transit Center	15-Aug-18
US Army Corps of Engineers (USACE) Nonstructural Flood Risk Management Workshop	15-Aug-18	Trade and Transit Center	14-Aug-18
G386 Mass Fatalities incident Response Course	16-Aug-18	Chester County Public Safety Training Campus	10-Aug-18
Flood Proofing Workshop (Afternoon format)	16-Aug-18	Wellsboro Borough Fire Department	15-Aug-18
US Army Corps of Engineers (USACE) Nonstructural Flood Risk Management Workshop	16-Aug-18	Wellsboro Borough Fire Department	15-Aug-18
G191 ICS/EOC Interface Workshop (G-191)	17-Aug-18	PEMA Headquarters Rm 112 (Elmerton Ave)	17-Aug-18
MGT385 Community Cybersecurity Exercise Planning (MGT-385 cyber) (TEEX)	30-Aug-18	PEMA Headquarters Rm 112 (Elmerton Ave)	27-Aug-18
G290 Basic Public Information Officer	30-Aug-18	Chester County Public Safety Training Campus	24-Aug-18
MGT384 Community Preparedness for Cyber Incidents (MGT-384)	30-Aug-18	PEMA Headquarters Room 112B	5-Aug-18
PER335 Critical Decision Making for Complex Coordinated Attacks	5-Sep-18	Northampton County EOC	31-Aug-18
AWR147 Rail Car Incident Response (AWR-147 RDPC format)	8-Sep-18	Lebanon County Fire School	8-Sep-18
MGT418 Readiness: Training Identification Preparedness Planning	11-Sep-18	Bucks County Public Safety Training Center	1-Aug-18
G271 Hazardous Weather and Flooding Preparedness	12-Sep-18	Clarion University	12-Sep-18

To register, visit Train PA: <u>https://pa.train.org</u>





15

Need Ideas For Getting The Word Out?

Each month, the PEMA External Affairs Office distributes numerous preparedness resources designed to help make communicating to your communities about preparedness easy. We encourage everyone to share this valuable information with their partner agencies, schools, faith-based organizations, family and friends.

These tools are emailed each month and are also available on at www.ready.pa.gov.



ReadyPA Monthly - Community preparedness information designed for citizens. Forward to libraries, schools, local municipalities, etc.

> **Fact Sheets** - One-page preparedness material about a specific hazard. Please make this easily printed information available to your community members, elected officials, civic organizations, and anyone who could benefit from this valuable information.

> > **Talking Points and Social Media Toolkit** - Graphics, tweet suggestions, and talking points for you to use on social media, websites, and when speaking to groups.

Featured Emergency Manager Tool

During the recovery phase of a disaster, disaster survivors do no always know where to turn for assistance. The After the Disaster booklet is designed to provide disaster survivors with information to help them get their lives back to normal. It provides information on how to help take care of your family and pets; how to deal with damaged property; and what documentation you will need to contact you insurance company, bank, or other entities. In addition, it provides names and contact information for agencies that may be available in the area to assist with the recovery. Finally, the booklet has a section where the disaster survivor can write vital information into the booklet such as location of the loss; vehicles destroyed; insurance company name; and more. The After the Disaster Booklet will be available to the county emergency management agencies after a disaster, through the PEMA area offices.



pennsylvania

Ready

Do you like what you're reading? To subscribe to this newsletter, email us at <u>RA-EMPEMAEXTAFFAIRS@pa.gov</u>. Please type "Subscribe to EMergent News" in the subject line.





www.Ready.PA.gov

Facebook www.facebook.com/BeReadyPA/



Twitter www.twitter.com/ReadyPA www.twitter.com/PEMADirector

PA